









# I-195 REDEVELOPMENT DISTRICT PROVIDENCE, RHODE ISLAND

# Level 1 Submission: Parcels 2,5,6



Creative Solutions

Meaningful Places















# **Reference Plan**

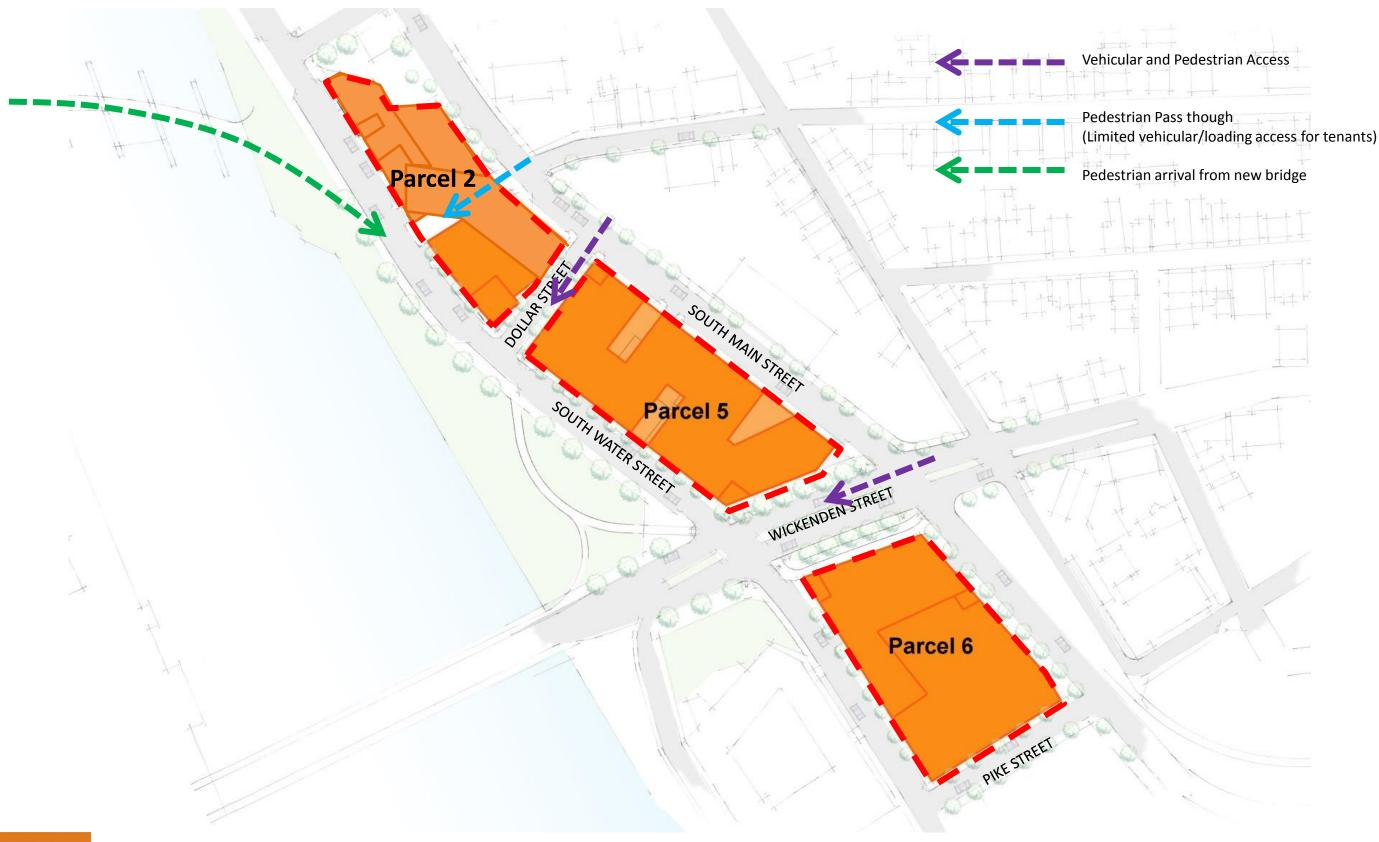




# The Row at College Hill

PROVIDENCE, RHODE ISLAND

# **Waterfront Access Diagram**





The Row at College Hill



# **Overall Rendering**

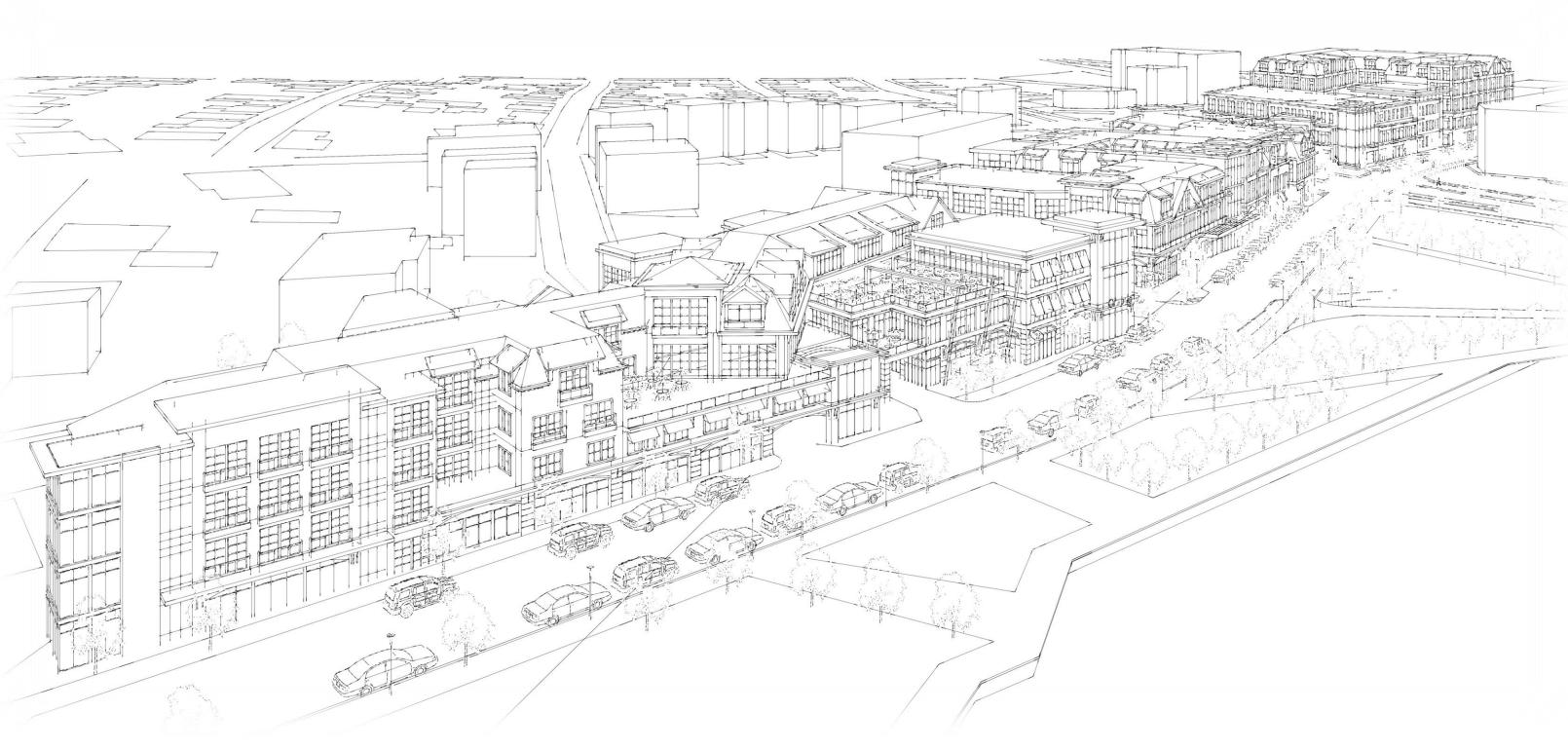




# The Row at College Hill

PROVIDENCE, RHODE ISLAND

# **Overall Rendering**






# The Row at College Hill

PROVIDENCE, RHODE ISLAND

# **Overall Sketch**





# The Row at College Hill


PROVIDENCE, RHODE ISLAND

#### **Area Totals**

	Parking						Totals	Totals w/
Parcel	Lower Level	Retail	Restaurant	Office	Residential	Hotel		Lower Level
2	30,500 93 Spaces	13,100	30,000	-	32,450 22 Apartments	48,400 70 Rooms	123,950	154,450
5	56,461 182 Spaces	48,500	-	-	92,500 82 Apartments	-	141,000	197,461
6	119,485 365 Spaces	13,000	-	203,500	-	-	216,500	335,985
Total	206,446 640 Spaces	74,600	30,000	203,500	124,950	48,400	481,450	687,896
All areas are in gross square feet.								



# **Sketch Parcels 2,5&6 (Retail& Residential)**





# The Row at College Hill

PROVIDENCE, RHODE ISLAND

# Program - Shops waterfront & neighborhood















# The Row at College Hill

PROVIDENCE, RHODE ISLAND

# Program - Residential
















# The Row at College Hill

PROVIDENCE, RHODE ISLAND

# **Program – Office**









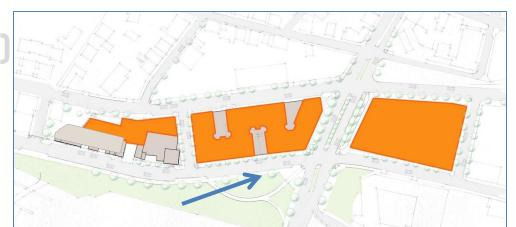




# The Row at College Hill

PROVIDENCE, RHODE ISLAND

## Sketch Parcels 5&6 (Retail, Residential & Office)





The Row at College Hill

PROVIDENCE, RHODE ISLAND

Carpionato

Creative Solutions

Meaningful Places

# Program - Restaurant











# The Row at College Hill

PROVIDENCE, RHODE ISLAND

# **Sketch Parcel 2 (Restaurant)**






The Row at College Hill

PROVIDENCE, RHODE ISLAND

# Program - Hotel









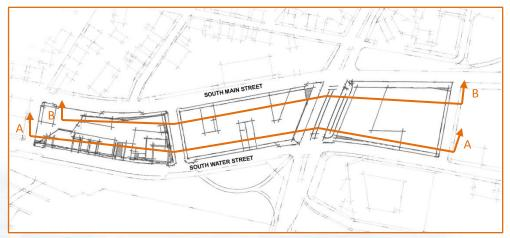


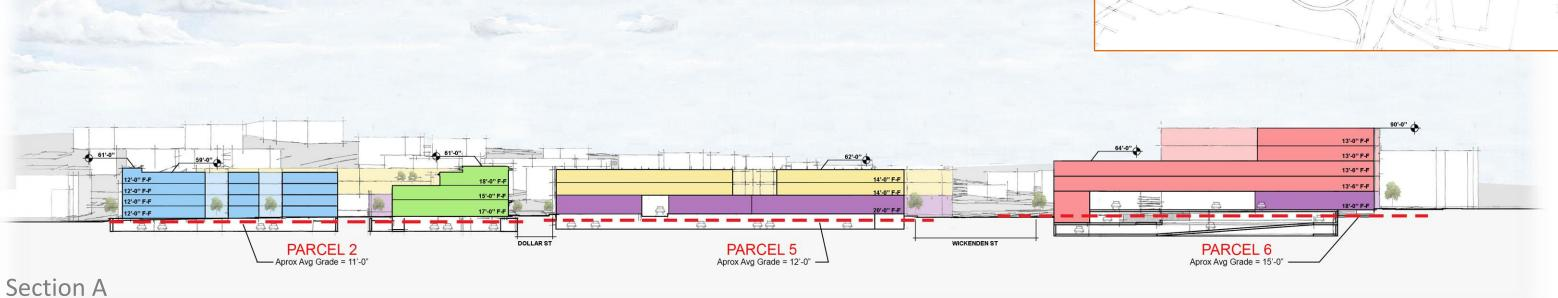


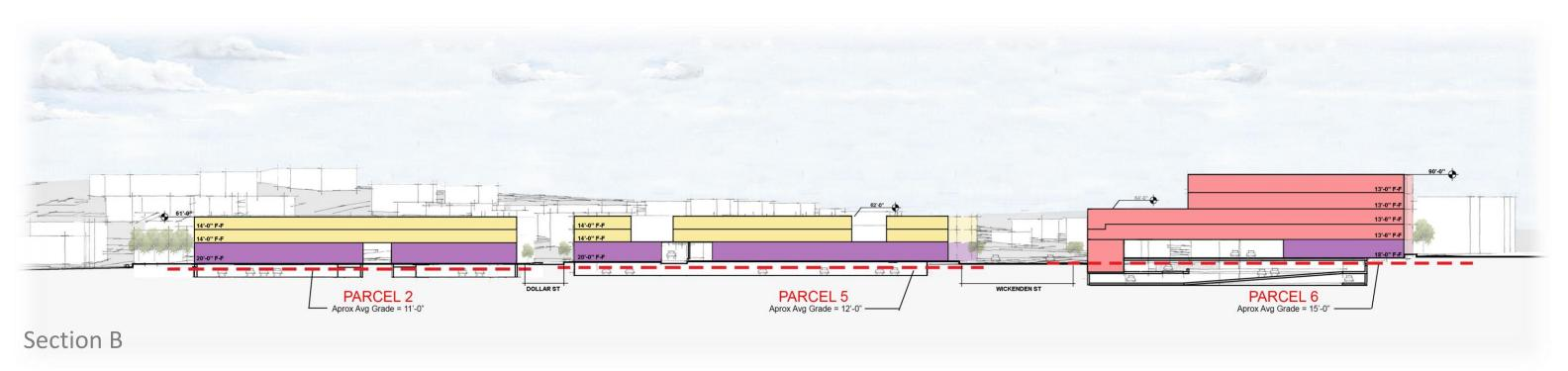
# The Row at College Hill

PROVIDENCE, RHODE ISLAND

# Overall Sections









# The Row at College Hill

PROVIDENCE, RHODE ISLAND

RETAIL
RESTAURANT

HOTEL
OFFICE
PARKING

RESIDENTIAL



# **Overall Ground Level Program Diagram**





# **Overall Second Level Program Diagram**









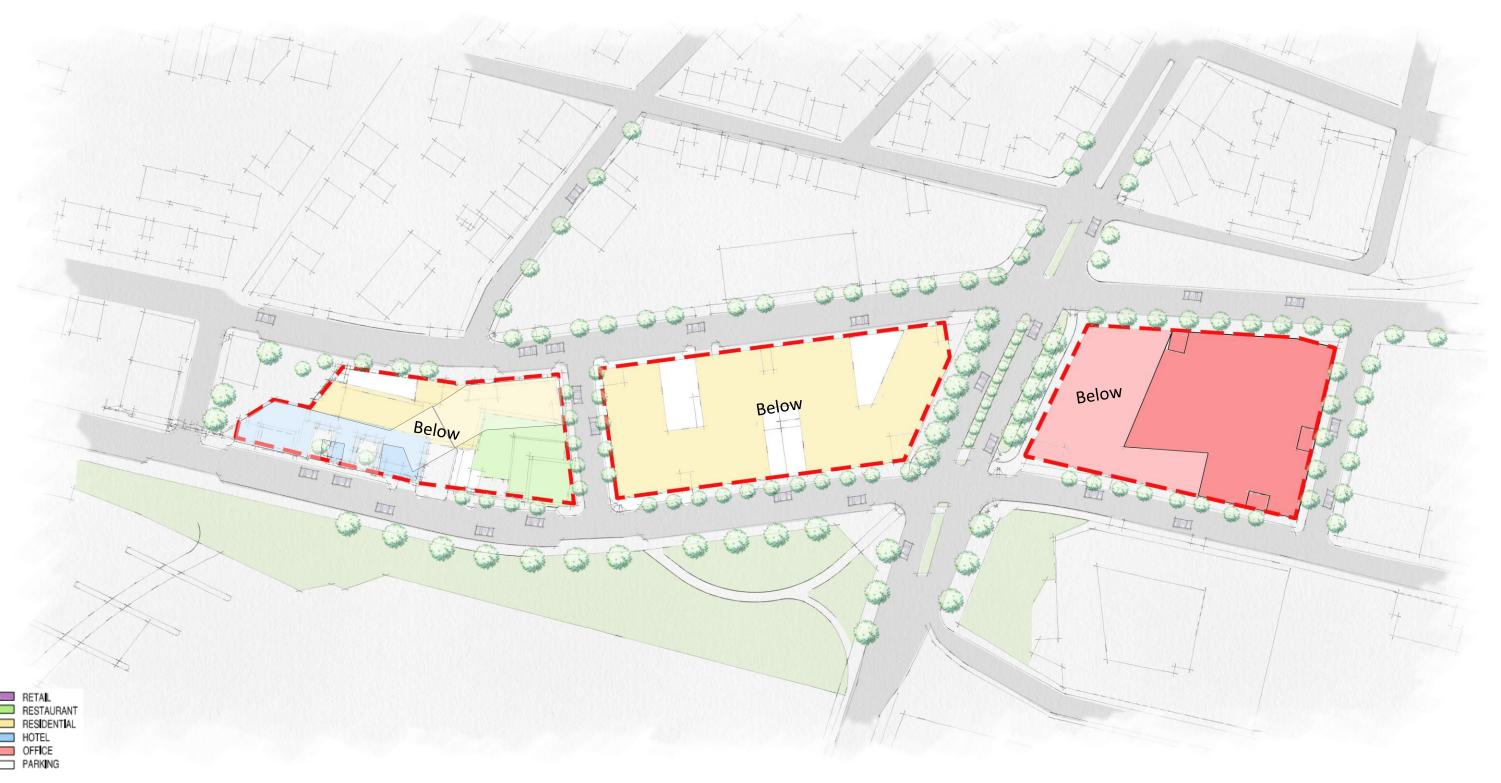
# **Overall Third Level Program Diagram**





PROVIDENCE, RHODE ISLAND

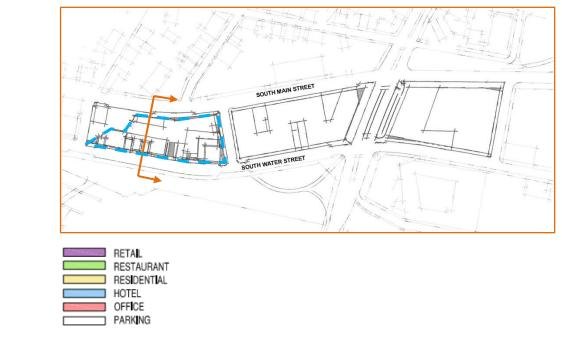
# **Overall Fourth & Fifth Level Program Diagram**

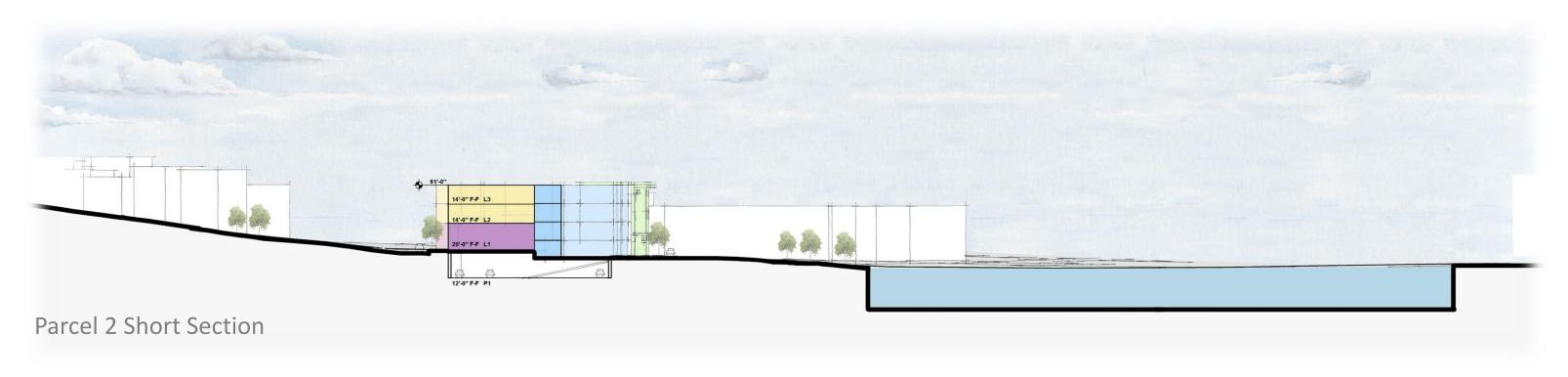




PROVIDENCE, RHODE ISLAND

# Parcel 2 Plans and Section









# Parcel 2 Enlarged Ground Floor RETAIL RESTAURANT RESIDENTIAL HOTEL PARKING. SOUTH MAIN STREET 123'-4 3/4" RETAIL RES, LOBBY RETAIL PEDESTRIAN PASSTHROUGH 45'-2 1/2" RESTAURANT HOTEL STAIRS VERT. 108'-0 1/4" 207'-3 3/4" SOUTH WATER STREET



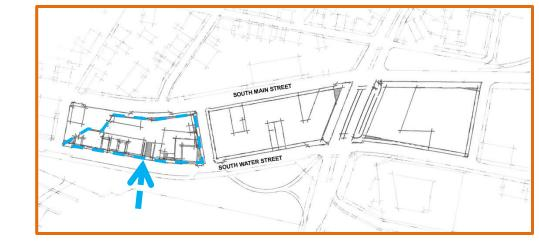
The Row at College Hill

PROVIDENCE, RHODE ISLAND

#### Parcel 2 Elevation

#### **General Materials**

Brick and Stone Siding and Paneling Glass and Aluminum Storefront







Overall- South Water Street Elevation



Parcel 2 - South Water Street Elevation

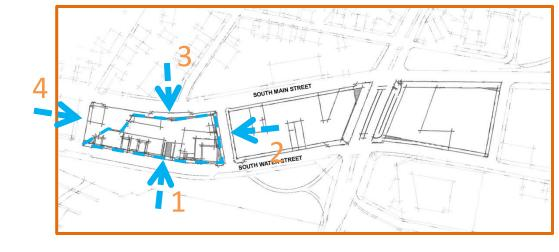


# The Row at College Hill

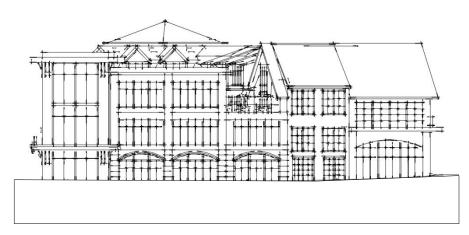


#### Parce 2 Elevations

AVERAGE GRADE : +11.0' BUILDING HEIGHT : +61.0'

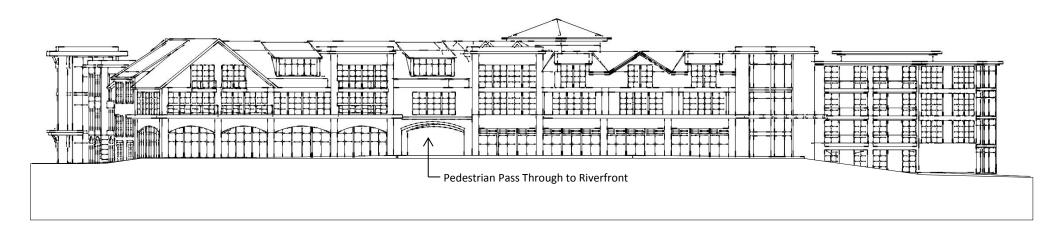






Elevation 1 – Facing S. Water St.

Elevation 2 – Facing Dollar St.



Elevation 3 – Facing S. Main St.

Elevation 4 – Facing James St.

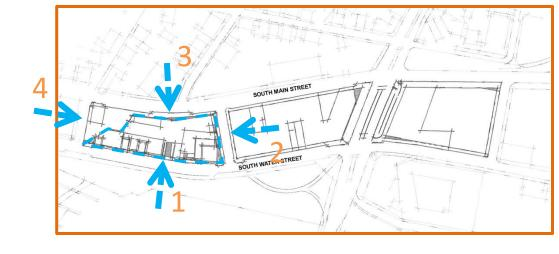


# The Row at College Hill



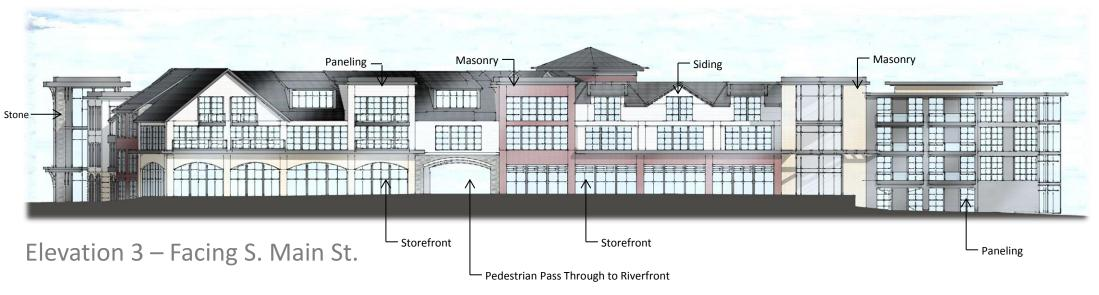
#### Parcel 2 Elevations

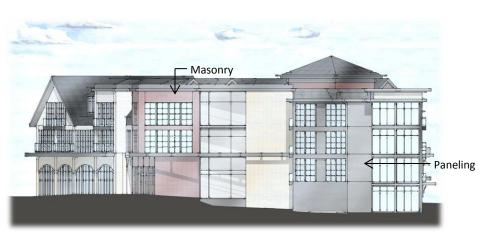
AVERAGE GRADE : +11.0' BUILDING HEIGHT : +61.0'











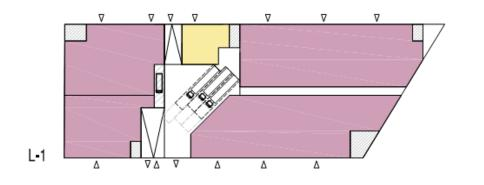
Elevation 4 – Facing James St.

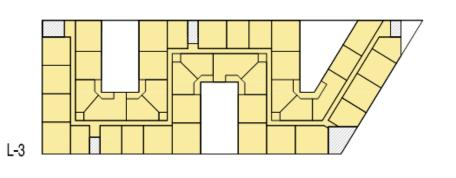


# The Row at College Hill

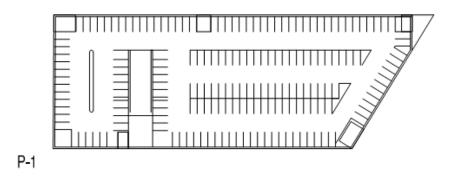


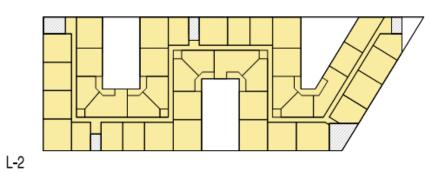
## Parcel 5 Plans & Section

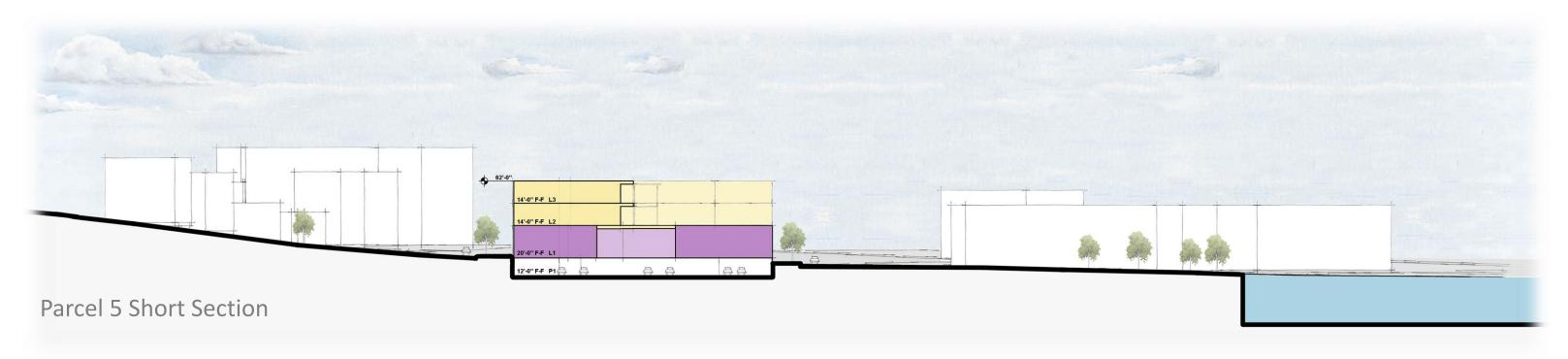








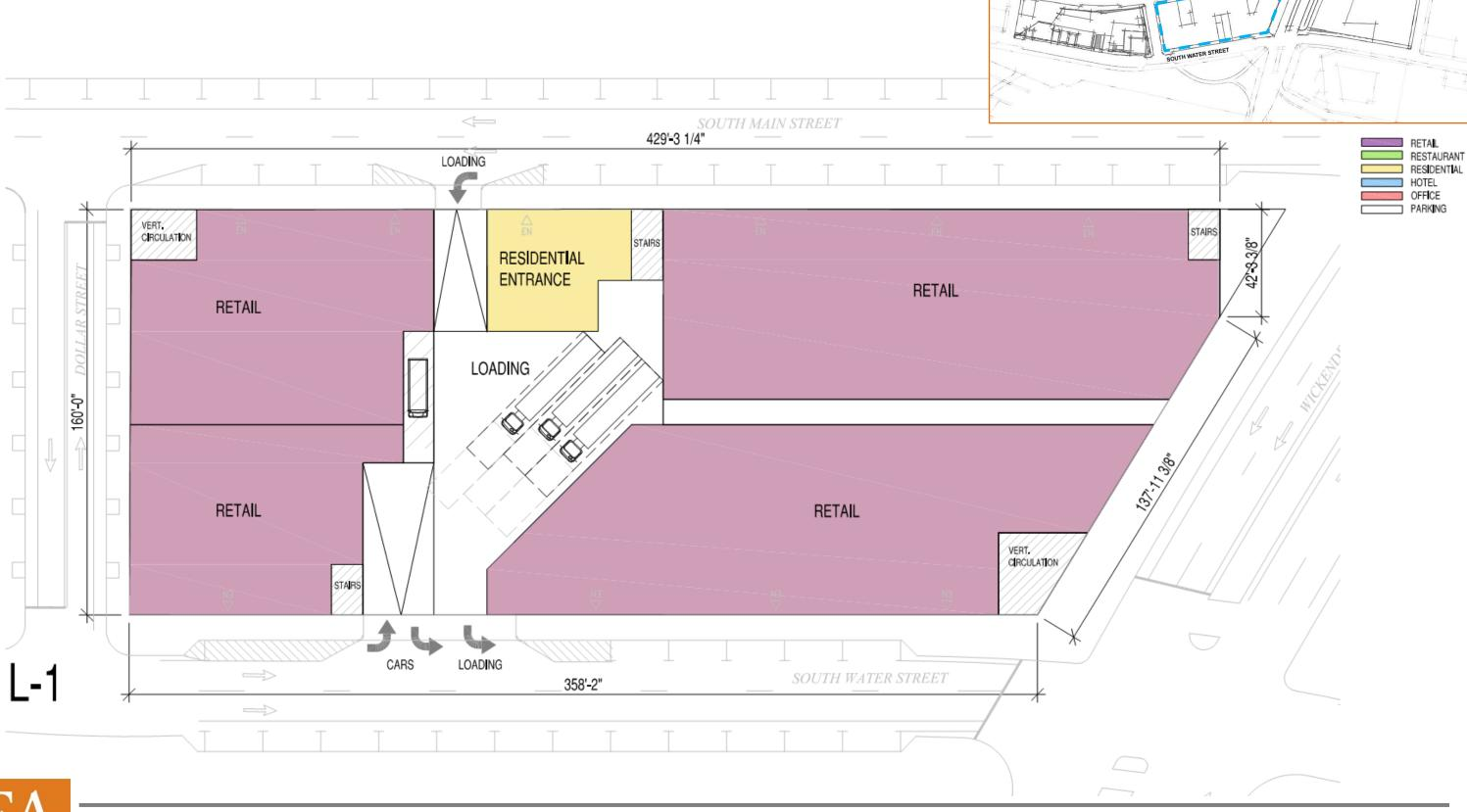






# The Row at College Hill

# Parcel 5 Enlarged Ground Floor



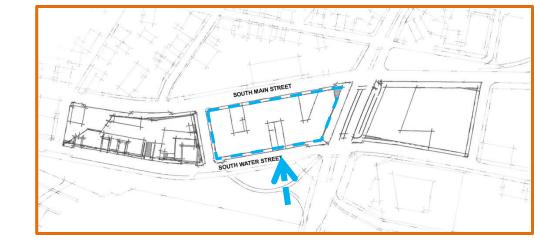


PROVIDENCE, RHODE ISLAND

#### Parcel 5 Elevation

#### **General Materials**

Brick and Stone Siding and Paneling Glass and Aluminum Storefront







Overall- South Water Street Elevation



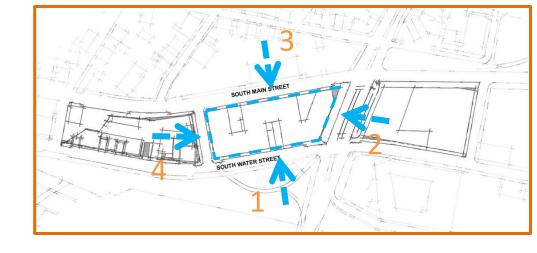


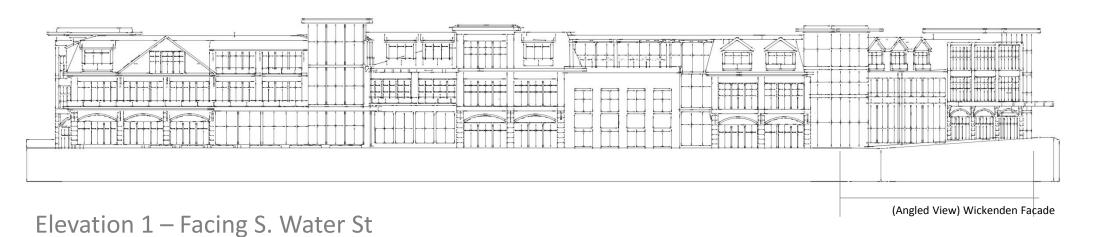
# The Row at College Hill



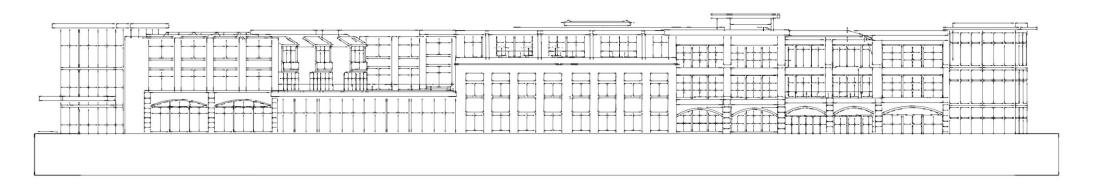
#### Parcel 5 Elevations

AVERAGE GRADE : +12.0' BUILDING HEIGHT : +62.0'





Elevation 2 – Facing Wickenden St.



Elevation 3 – Facing S. Main St.

Elevation 4 – Facing Dollar St.

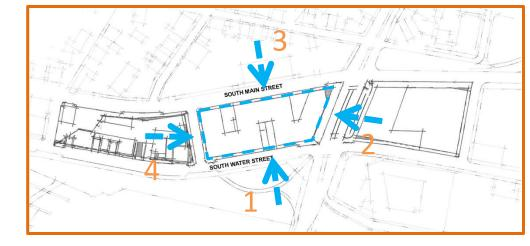


# The Row at College Hill

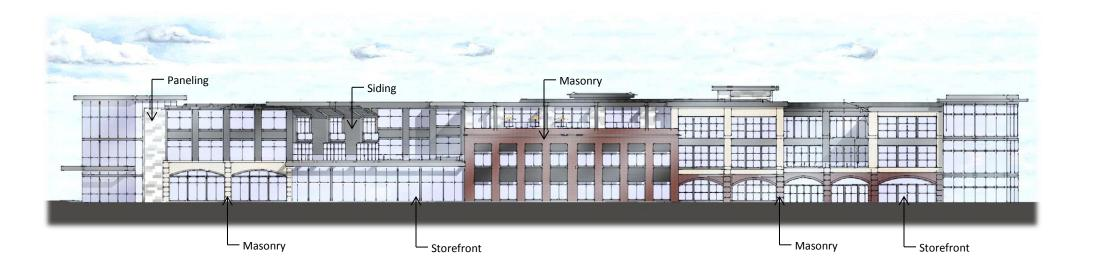
#### Parcel 5 Elevations

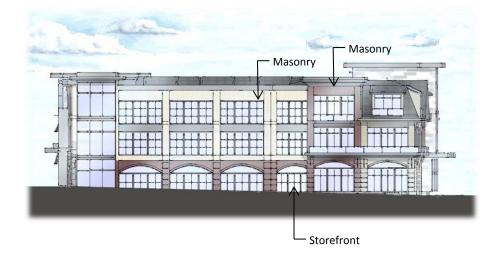
AVERAGE GRADE : +12.0' BUILDING HEIGHT : +62.0'









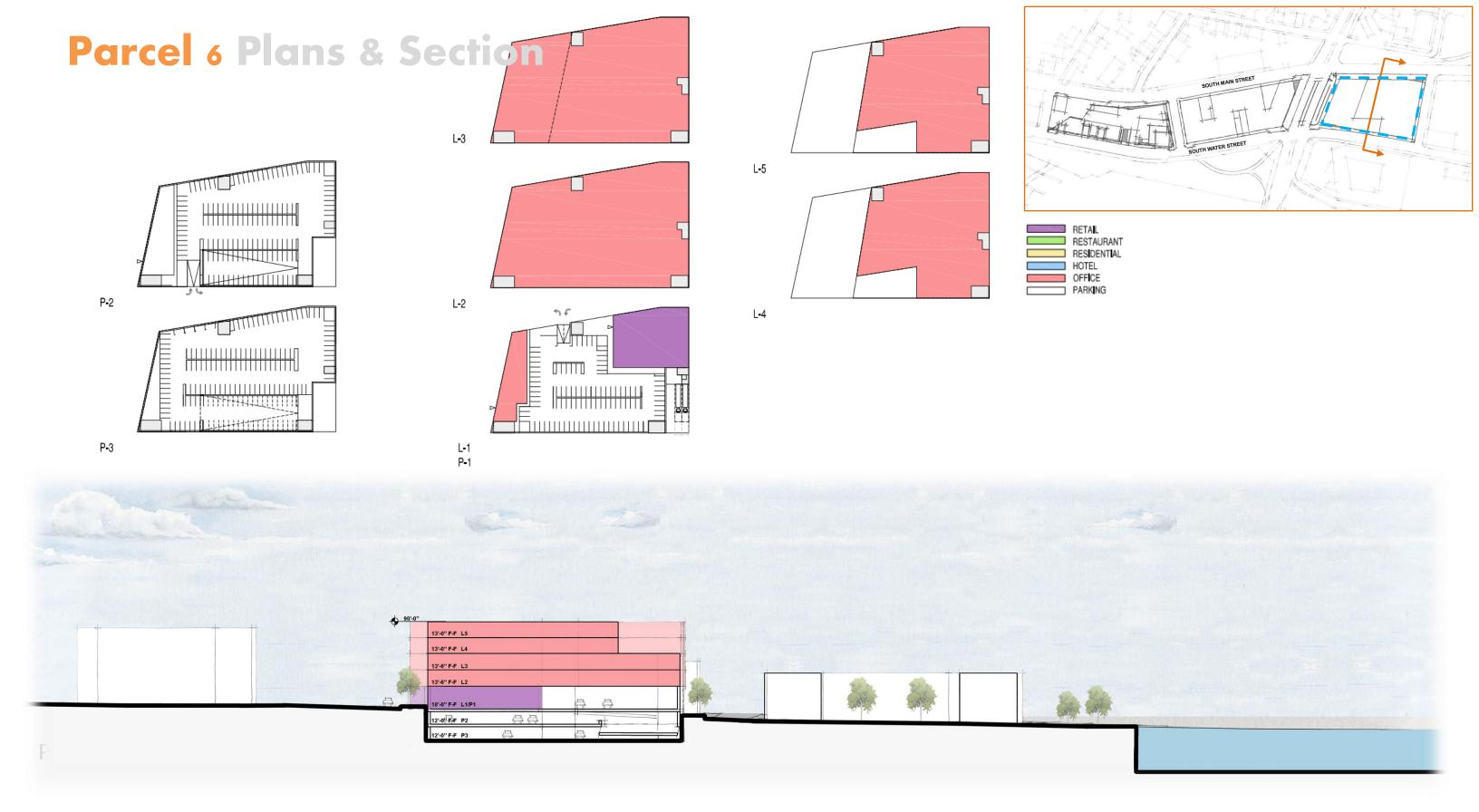


Elevation 4 – Facing Dollar St.



# The Row at College Hill

Elevation 3 – Facing S. Main St.



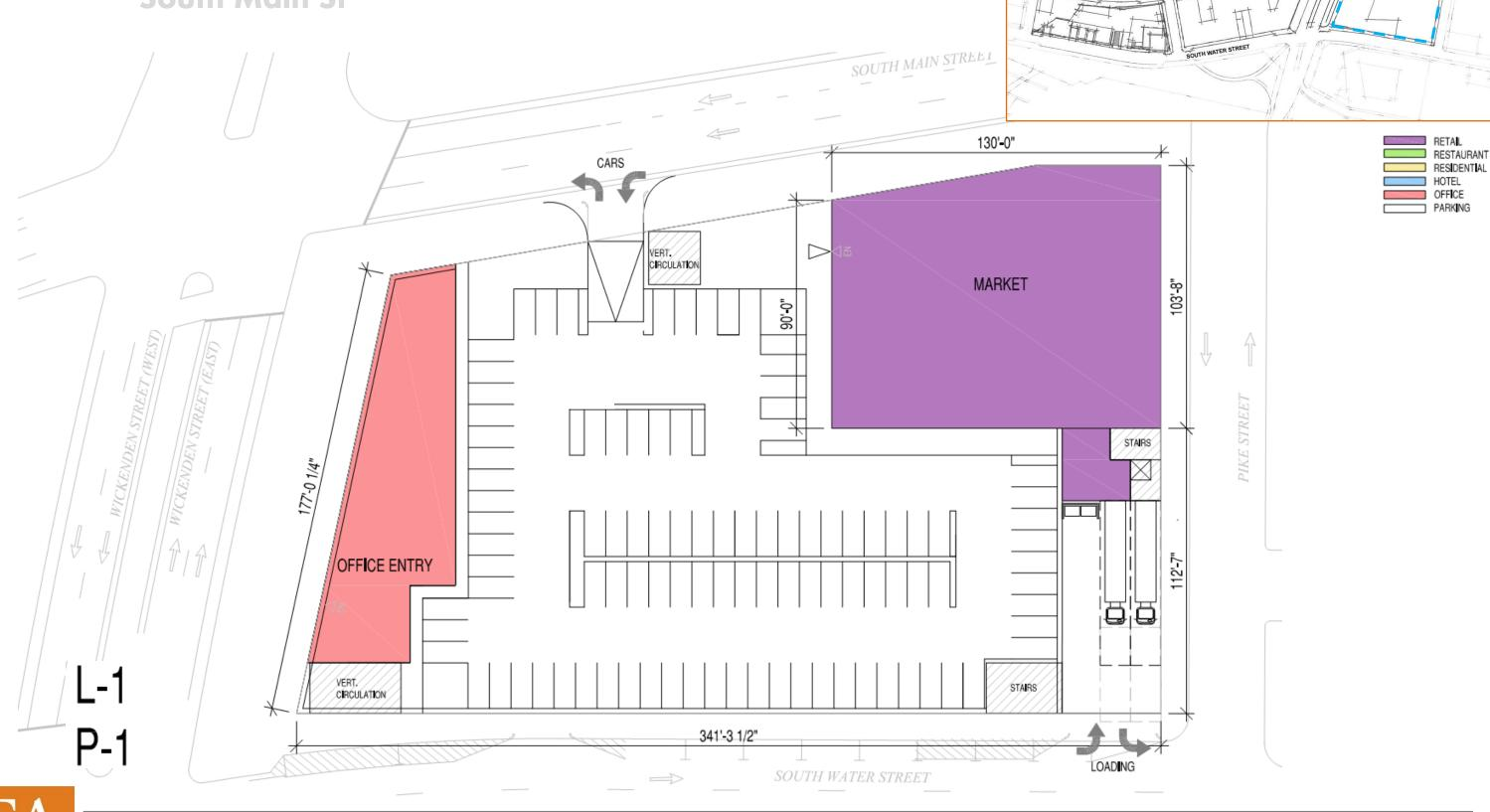


# The Row at College Hill



# Parcel 6 Enlarged Ground Floor

South Main St





# The Row at College Hill



# Parcel 6 Enlarged Ground Floor **South Water St** SOUTH MAIN STREET RETAIL RESTAURANT RESIDENTIAL HOTEL OFFICE ENTRY



# The Row at College Hill

PROVIDENCE, RHODE ISLAND

LOADING

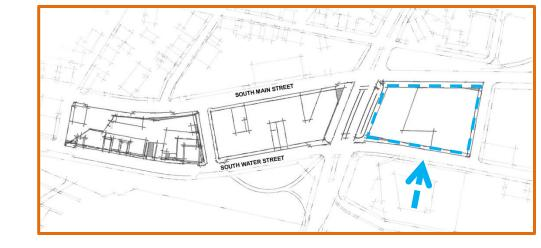


SOUTH WATER STREET

#### Parcel 6 Elevation

#### **General Materials**

Brick and Stone Siding and Paneling Glass and Aluminum Storefront









Overall- South Water Street Elevation



Parcel 5 - South Water Street Elevation



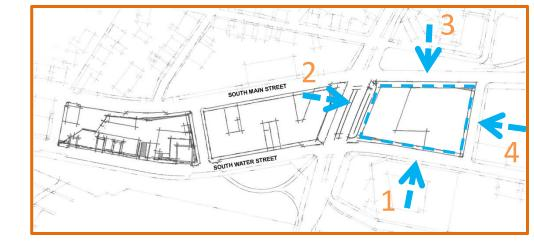
# The Row at College Hill

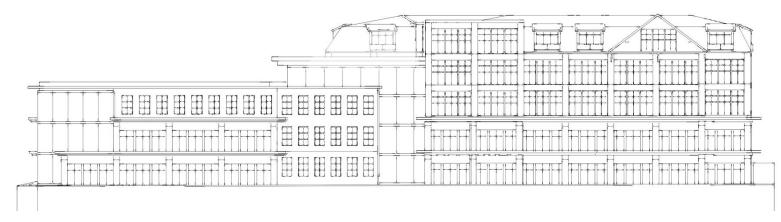
#### Parcel 6 Elevations

AVERAGE GRADE : +15.0'

**BUILDING HEIGHT** 

C-2 : +65.0′ W-2 : +90.0′

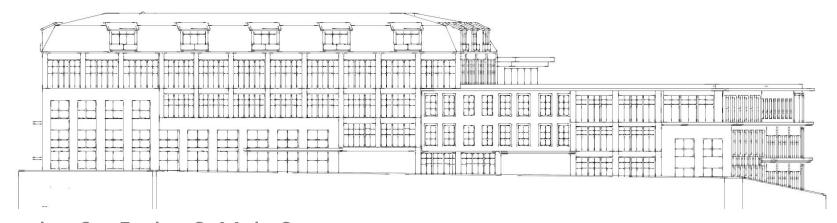




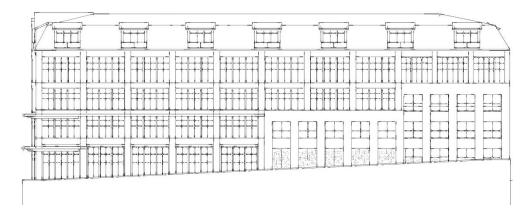
Elevation 1 – Facing S. Water St.



Elevation 2 – Facing Wickenden St



Elevation 3 – Facing S. Main St.



Elevation 4 – Facing Pike St.



# The Row at College Hill

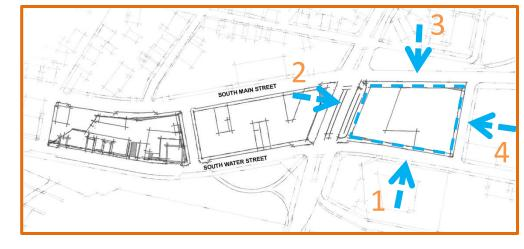


#### **Parcel 6 Elevations**

AVERAGE GRADE : +15.0'

**BUILDING HEIGHT** 

C-2 : +65.0' W-2 : +90.0'







Elevation 2 – Facing Wickenden St





# The Row at College Hill

